Driving Directions to Elder High School

(I-75 Heading NORTH)

Exit at the 50 West (River Road) exit off the bridge Once you cross the viaduct, take Elberon Avenue. Proceed up the hill, going around a few bends. At the second light, turn left onto West 8th St. Turn right on Seton Ave. Turn left on Vincent Ave. Elder is straight ahead.

(I-71 Heading SOUTH)

Take 50 West off of Fort Washington Way Once you cross the viaduct, take Elberon Avenue. Proceed up the hill, going around a few bends. At the second light, turn left onto West 8th St. Turn right on Seton Ave. Turn left on Vincent Ave. Elder is straight ahead.

(I-75 Heading SOUTH)

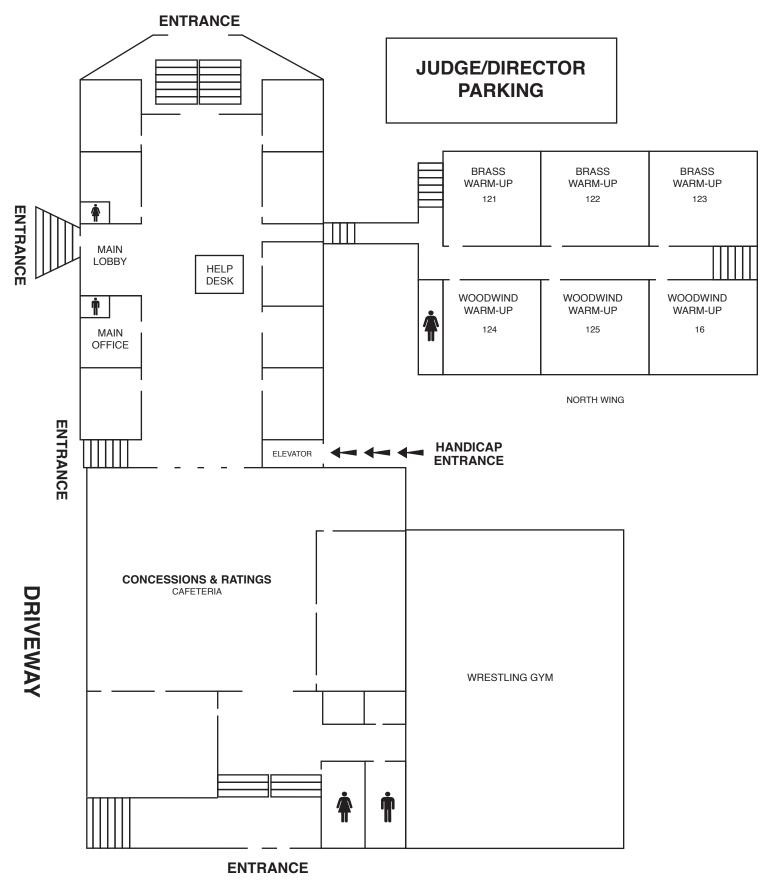
Take the Freeman Ave. Exit Take a right at the second light (8th Street). You are approximately 3.5 miles from Elder. Straight through on 8th street up the hill. This is now Glenway Avenue. Proceed all the way up the hill; at the top of the hill there is a 5-way stop. Go straight through the light. Turn left at the next street (Beech Ave). Turn right at the next street (Vincent Ave). Elder is straight ahead.

(I-74 Heading EAST)

Take I-74 East to the Rybolt-Harrison Rd. Exit Turn left at Rybolt and then a quick right at the light at Harrison. Stay on Harrison until Race Rd. Take a right at Race. Race will become Glenway. Stay on Glenway for about 4-5 miles. You will pass Elders student parking lot and then Seton H.S. Just past Seton take a right onto Beech. Turn right on Vincent. Elder is straight ahead.

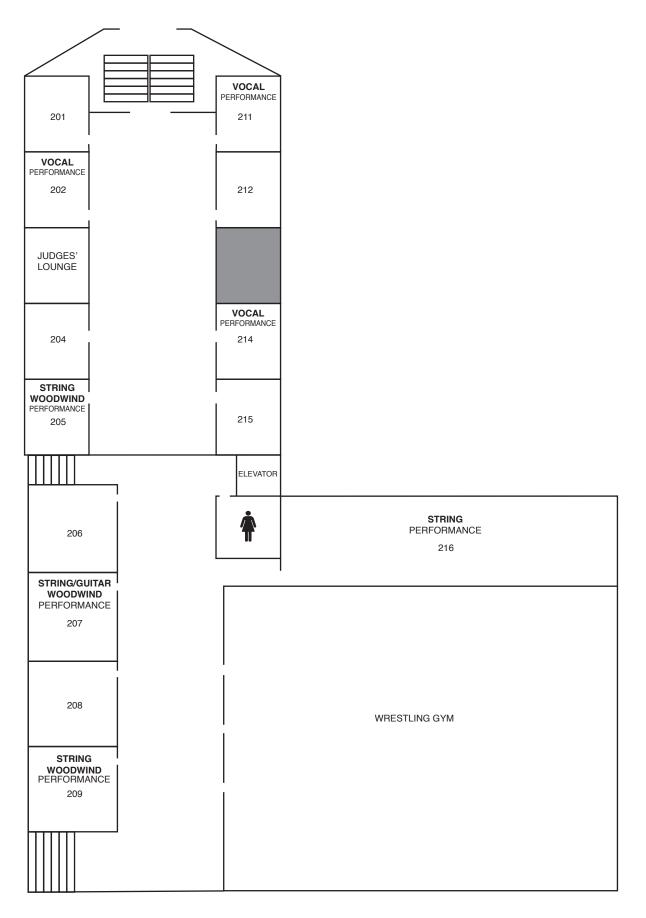


ELDER HIGH SCHOOL MAIN FLOOR

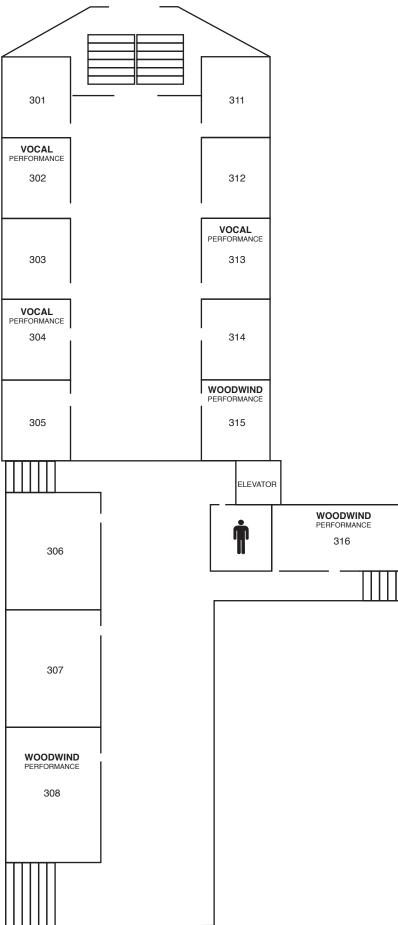


DRIVEWAY

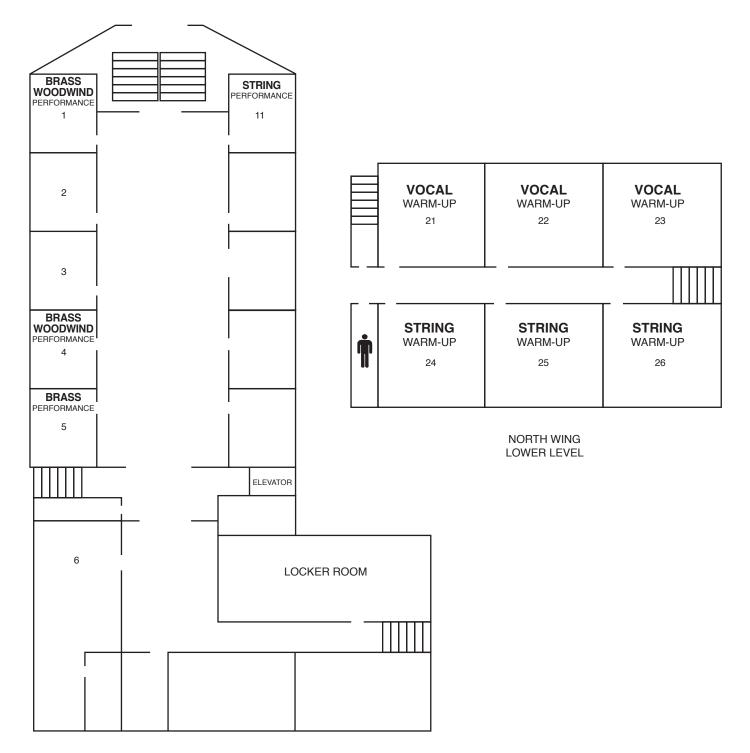
ELDER HIGH SCHOOL 2ND FLOOR



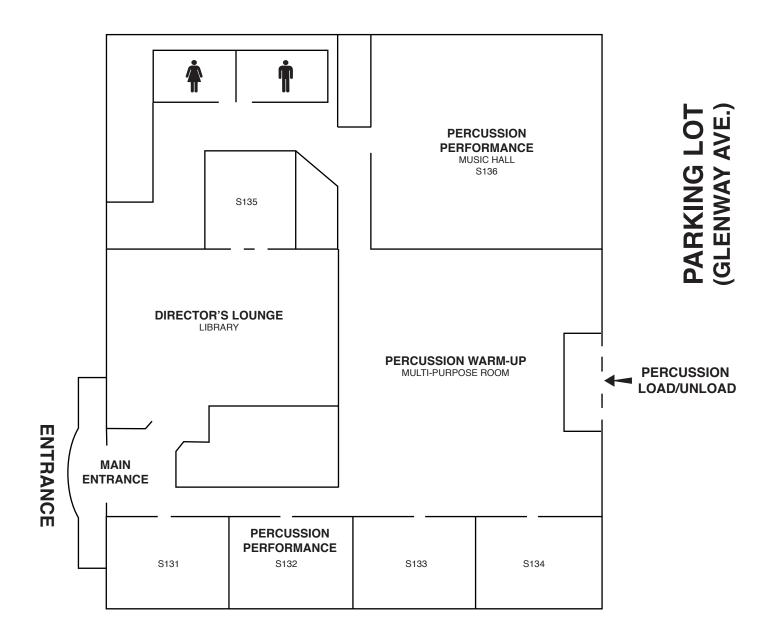
ELDER HIGH SCHOOL 3RD FLOOR



ELDER HIGH SCHOOL BASEMENT



ELDER HIGH SCHOOL SCHAEPER CENTER



DRIVEWAY

SETON AUDITORIUM

TO MAIN BUILDING